SUMMATIVE ASSESSMENT - I - 2021 - 22 SOCIAL STUDIES

(English Medium)

Class: X (Max. Marks: 100) Time: 3.15 Mnts.

| | AS - I | | | | AS - II | | | AS - III | | | AS - IV | | | AS - V | | | | |
|-------|--------|-------|-------|-------|---------|----|-------|----------|-----|-------|---------|------|----|--------|----|----|----|----|
| Q.No | 1-4 | 13-16 | 21-23 | 29-30 | 5-6 | 17 | 24-25 | 31 | 7-8 | 18-19 | 26 | 9-11 | 27 | 32 | 12 | 20 | 28 | 33 |
| Marks | | | | | B | | T = 7 | | | | | | | | | | | |
| Total | | 1 | | , TI | 1 | 2 | | | | | | | | | | | | |

| Name of the student: | Roll Number: |
|----------------------|--------------|
| | |

INSTRUCTIONS:

- 1. 15 minutes are allotted for reading the question paper in addition to 3.00 hour's which is allotted for writing the answers.
 - 2. All answers should be written in the separate answer booklet
- 3. There are four sections in the question paper
- 4. There is an internal choice in section IV
- 5. In question No. 33 both A & B (India map and World map) should be answered separately

SECTION - I

Note: 1. Answer all questions.

2. Each question carries 1 Mark.

 $12 \times 1 = 12$

- 1. Which longitude is taken as Indian Standard merdian?
- 2. Expand GDP

os a binso 1

- 3. What is meant by 'Organised Sector'?
- 4. Identify which is not a Himalayan River (River Gangas, River Indus, River Krishna, River Bramhaputra)
- 5. Who called that the 20th Century as "The age of Extremes"?
- 6. What was the immediate cause for the world war II?
- 7. Who established Nazi Party?
- 8. Name the movement which was started in 1942 August by Gandhiji?

- 9. Who wrote the poem of "Sare Jahan Se Acha Hindustan Hamara"?
- 10. Name the International organisation which was established after world war - I
- 11. Plot the International on a bargraph.

| Name of the state | IMR per 1000 (2006) | | | | |
|-------------------|---------------------|--|--|--|--|
| Himachal Pradesh | 36 | | | | |
| Bihar | 62 | | | | |

Arrange the given states from north to south according to their location.

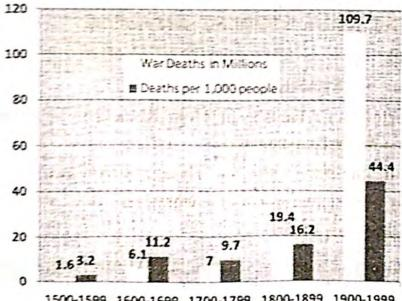
Tamilnadu, Haryana, Madhya Pradesh, Telangana

SECTION - II

Note: 1. Answer all the questions.

2. Each question carries 2 Marks.

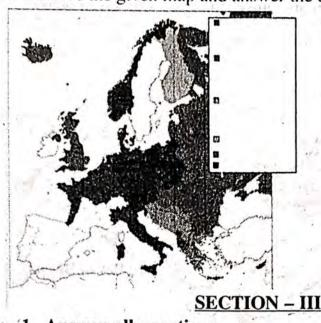
- 13. What are the major Relief divisions in India
- 14. Write any two consequences of the world wars
- 15. How many calegonies of economic activities are there? What are they?
- 16. With the creation of muslim nation, Pakistan, a painful and unimaginable situation arose before many people in 1947. - Comment.
- 17. The drains on rivers have gradually lost its water storage capacity in present days. Write any two reasons for it.
- 18. Write any two slogans to control global warming.
- 19. Observe the given graph and analize it.



1600-1699 1700-1799

[Contd... 3rd

20. Observe the given map and answer the questions given below.



- i) What does the above map explain
- ii) Write any one island from the given map.

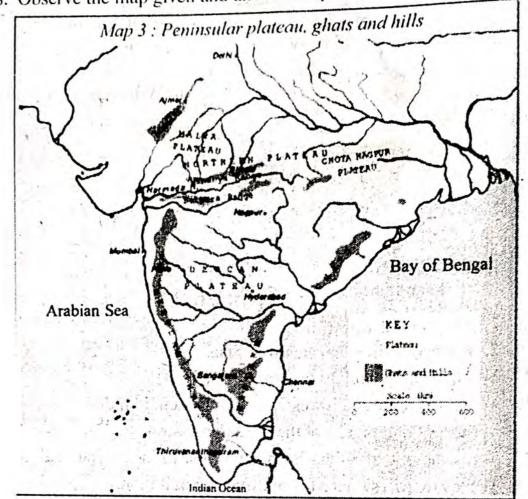
Note: 1. Answer all questions.

2. Each question carries 4 Marks.

 $8 \times 4 = 32$

- 21. Write about the importance of Himalayas
- 22. Write about the south west monsoon system in India.
- 23. Write any four results of the great depression.
- 24. Write the role of Subhash Chandra Bose in Indian National movement.
- 25. Write any two slogans to control water pollution.
- 26. Write any four suggestions to avoid wars and maintain world peace.
- 27. Observe the given information and answer the questions given below.
- i) In which country the Debates over socialism in • 1850s-1880s Russia. Bloody Sunday and the revolution Formation of the Russian Social · 1898 Democratic Workers Party. happended? ii) What is Civil The Bloody Sunday and the • 1905 Revolution 2nd March - Abdication of the Tsar. 24th October - Bolshevik • 1917 uprising in Petrograd. the server todo (i) or series and the wallers are made service The Civil War 1918-20 · Formation of Comintern • 1919 a mains in the war sile our soil Beginning of Collectivisation • 1929 dig "bjeco j [Turn Over

28. Observe the map given and anwer the questions given below.



- i) Which mountains are located as the northern boundary to deccan plateau.
- ii) Name the oldest folded mountains in India.

- Note: 1. Answer all questions.
 - 2. Each question carries 8 Marks.
 - 3. There is an internal choice for each question
 - 29. a) Explain about the schooling evolution in Himachal Pradesh.

- b) How are human activities contributing to Global warming.
- 30. a) "Both the two world wars effected all the countries in the world during the first half of the 20th Century." Do you agree with the statement? Or oppose it?

(Or)

b) "Integration of various princely states into the new Indian nation was a challenging task." - comment.

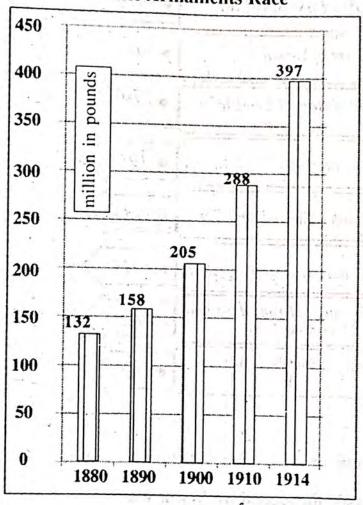
[Contd... 5th

31. a) What are disagrements between "Developed" and "Developing" countries about AGW?

(Or)

- b) Which aspects of forming practices were regulated in the context of Hiware Bazar to improve the water conservation?
- 32. a) Observe the graph and answer the questions given below.

The Armaments Race



- i) What does the graph explain
- ii) What was the military expenditure by the great powers in 1880?
- iii) What was the military expenditure by the great powers in 1914?
- iv) What was the major incident happened in 1914?

(Or)

b) Observe the table and answer the questions given below.



- i) Which treaty was conducted after the world war I?
- ii) When did the second world war started?
- iii) In which year UNO was formed?
- iv) What was the major incident happened in 1917?

Sagrady of the dustrial addition on a

ingricipal de moder totale, tribit de la 1929

| 33. a) Locate the following p | places in the given out line map of India |
|-------------------------------|--------------------------------------------|
| i) Himachal Pradesh | ii) River Godavari |
| iii) Tropic of cancer | iv) Mount K ₂ |
| (Or) | |
| v) Sikkim | vi) River Indus |
| vii) Pakstrait | viii) Ladakh |
| (Or) | |
| b) Locate the following pl | aces in the given outline map of the World |
| i) Germany | ii) Japan |
| iii) Atlantic Ocean | iv) United States of America |
| (Or) | |
| v) Italy | vi) Russia |
| vii) Indian Ocean | viii) Brazil |

